

Recommended Districting Plan CITY COUNCIL PROPOSED MODIFICATIONS & MOTIONS REPORT JUNE 22, 2022

The following proposed modifications will be considered during the June 22, 2022, City Council meeting. Only those modifications that met the Charter-prescribed 72-hour deadline will be considered. The mayor (presiding officer) will take the duplicate and larger modifications first and then will take the remaining ones in the order received, as listed below.

Plan ID	Submitter	Other Modifications Included Within This Modification	Motion needed	Date & Time Submitted
132556	CM Arnold (D4)	Includes 132518 and 132520	Yes.	6/16/2022 4:59 p.m.
132520	CM Arnold (D4)	Includes 132518	132556 includes this modification; If 132556 passes, no motion is necessary.	6/8/2022 5:33 p.m.
132518	CM Arnold (D4)		132556 and 132520 each include this modification; If either passes, no motion is necessary.	6/16/2022 4:59 p.m.

132516	CM Jesse Moreno (D2) & CM Adam Bazaldua (D7) proposed changes to D2, D5, D7, D9 & D14	If 132516 passes, then 132390 will fail because of contiguity issues and no motion can be made.	
132390	DMPT Resendez (D5)	If 132516 passes, no motion is in order. If 132516 fails, a motion is in order.	6/14/2022 11:26 p.m.
132432	CM Gay Willis (D13) & CM Omar Narvaez (D6)	Yes.	6/16/2022 3:05 p.m.



City of Dallas 2021-22 Redistricting

District 4 Map Modification -3 Analysis - (ID-132556)

Modification Summary – MOD ID: COD-CC-Dist4-Mod 3 (Submitter: CM Carolyn King Arnold)
Date Submitted: - 6-16-2022
Current Status : Requested modification to the Redistricting Plan as modified on 6-8-2022 by the City Council
REVIEW CRITERIA FOR PLAN ACCEPTANCE
1. Maximum Deviation Less than 10%: Population Difference between most populated and least populated district divided by ideal population is less than 10% Plan meets Criteria Plan Max Deviation – 9.05% Population Difference between district divided by ideal population is less than 10% Plan meets Criteria Plan does not meet Criteria
2. Contiguity: All districts should be geographically contiguous. Plan meets Criteria Plan does not meet Criteria
3. Unassigned Census Blocks $oxedsymbol{oxtime}$ Plan does not meet Criteria
4. Change Description
Move Hampton to Illinois to Rugged to Kiest Blvd. from District 3 to District 4
Move boundaries of RL Thorton Freeway to Ledbetter Dr. to Marsalis Ave. to Laureland Rd. from District 4 to District 3.

Kiest Park has historically been in District 4 and it's a park that is utilized by

District 4 and to balance population.

5. Change Impact

Total Population Change Analysis

	Current Population	Changed Population	Change
District 3	93,156	92,578	-578
District 4	91,522	92,100	578

VAP Change Analysis

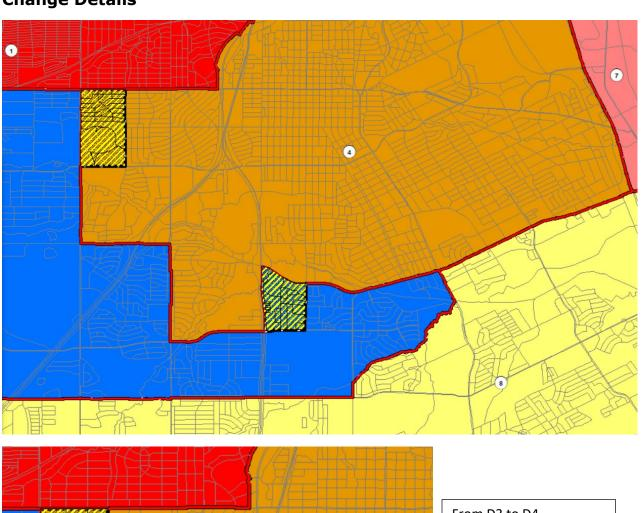
	Current Hisp%	Current NH-White%	Current NH-Black
District 3	41.60%	10.50%	43.40%
District 4	44.80%	4.40%	48.20%

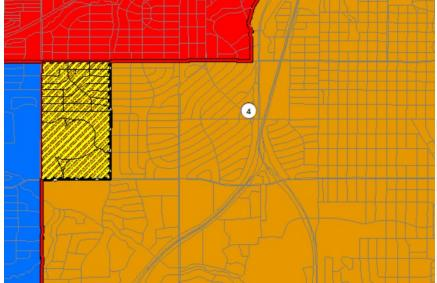
	Changed Hisp%	Changed NH-White%	Changed NH-Black
District 3	40.50%	10.40%	44.40%
District 4	45.80%	4.50%	47.00%

Change %

	Changed Hisp%	Changed NH-White%	Changed NH-Black
District 2	-1.10%	-0.10%	1.00%
District 5	1.00%	0.10%	-1.20%

Change Details

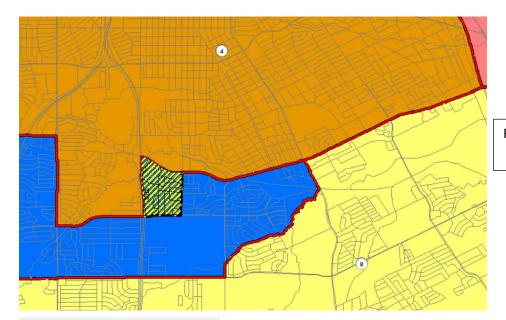




From D3 to D4

Total Selected: 1,711 Info:

HISP: 1,530 NH_WHITE: 86 NH_BLACK: 67 NH_ASIAN: 02 VAP: 1,244 HVAP: 1,080 NH_WVAP: 78 NH_BVAP: 65 NH_ASIANVA: 02



From D4 to D3

Total Selected: 1,138 Info:

HISP: 355 NH_WHITE: 17 NH_BLACK: 744 NH_ASIAN: 08 NH_ASIAN: 08 VAP: 861 HVAP: 214 NH_WVAP: 13 NH_BVAP: 615 NH_ASIANVA: 08



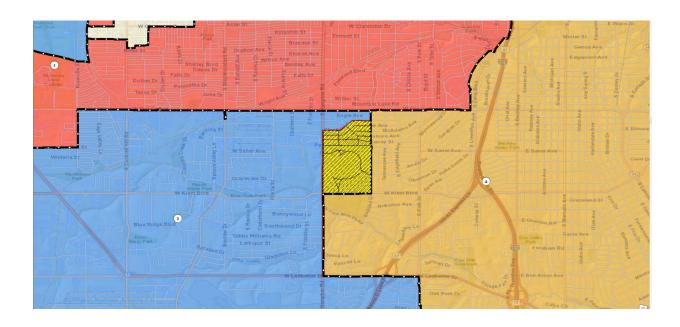
City of Dallas 2021-22 Redistricting

District 4 Map Modification -1 Analysis - (ID-132520)

Carolyn King Arnold)
Date Submitted: - 6-8-2022
Current Status : Requested modification to the Redistricting Plan as modified on 6-8-2022 by the City Council
REVIEW CRITERIA FOR PLAN ACCEPTANCE
1. Maximum Deviation Less than 10%: Population Difference between most populated and least populated district divided by ideal population is less than 10%
Plan meets Criteria Plan Max Deviation – 9.05%
2. Contiguity: All districts should be geographically contiguous. Plan meets Criteria Plan does not meet Criteria
3. Unassigned Census Blocks \square Plan does not meet Criteria
4. Change Description
This map moves the neighborhood of Kiest Park south of Glenfield Ave into Council District 4.

The proposed amendment is designed to support the greater interest of community interest, culture, social, economic, educational and political

access, and issues as it relates to quality of life and equity.



5. Change Impact

Total Population Change Analysis

	Current Population	Changed Population	Change
District 3	93,156	92,142	-1,014
District 4	91,522	92,536	1,014

VAP Change Analysis

	Current Hisp%	Current NH-White%	Current NH-Black
District 3	41.60%	10.50%	43.40%
District 4	44.80%	4.40%	48.20%

	Changed Hisp%	Changed NH-White%	Changed NH-Black
District 3	41.10%	10.50%	43.80%
District 4	45.20%	4.50%	47.70%

Change Details		
NH-White	65	
NH-Black	37	
NH-Asian	1	
Hispanic	896	
Other	15	
Total	1,014	



City of Dallas 2021-22 Redistricting

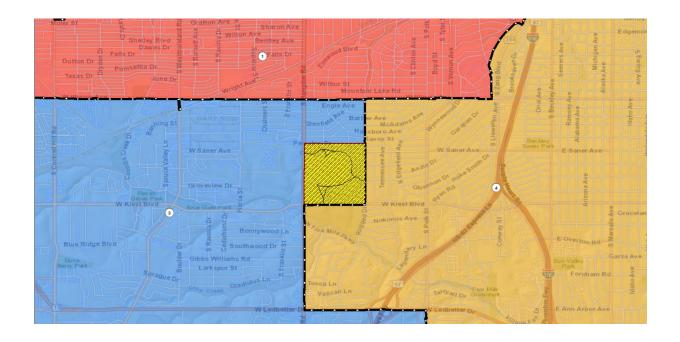
District 4 Map Modification 2 Analysis (ID-132518)

Modification Summary - MOD ID: COD-CC-Dist4-Mod2 (Submitter: CM Carolyn King Arnold) **Date Submitted:** - 6-16-2022 **Current Status**: Requested modification to the Redistricting Plan as modified on 6-8-2022 by the City Council. REVIEW CRITERIA FOR PLAN ACCEPTANCE 1. Maximum Deviation Less than 10%: Population Difference between most populated and least populated district divided by ideal population is less than 10% Plan meets Criteria → Plan does not meet Criteria Plan Max Deviation - 9.05% **2. Contiguity:** All districts should be geographically contiguous. Plan meets Criteria ☐ Plan does not meet Criteria 3. Unassigned Census Blocks N Plan meets Criteria $oxedsymbol{ox{oxedsymbol{ox{oxedsymbol{ox{oxedsymbol{ox{oxedsymbol{ox{oxedsymbol{ox{oxedsymbol{ox{oxedsymbol{ox{oxedsymbol{ox{oxedsymbol{ox{oxedsymbol{ox{oxed}}}}}}}$

4. Change Description

This map moves the Kiest Park neighborhood into Council District 4 for the purposes of creating the center or core for the community (social, economic, etc.) reasons. The park helps to create and maintain community synergy!

This particular modification speaks to providing a community of interest & nexus which supports social, political access points whereby community can assemble to promote/voice their positions on all incidents/scenarios which affects their day-to-day life experiences. Keeping the community "glued" helps to create the village needed to make Dallas safe – definitely utilizing the Equity Lenses.



5. Change Impact - None

Change Details

NH-White	0
NH-Black	0
NH-Asian	0
Hispanic	0
Total	0



City of Dallas 2021-22 Redistricting

District 2 & 7 Map Modification -1 Analysis - (ID-132516)

Modification Summary – MOD ID: COD-CC-Dist2-7-Mod 1 (Submitter: CM CM Jesse Moreno (D2) & CM Adam Bazaldua (D7)

Date Submitted: - 6-16-2022

Current Status: Requested modification to the Redistricting Plan as

modified on 6-8-2022 by the City Council

REVIEW CRITERIA FOR PLAN ACCEPTANCE

1. Maximum Deviation Less than 10 most populated and least populated di less than 10%	•
Plan meets Criteria Plan Max Deviation – 9.97%	Plan does not meet Criteria
2. Contiguity: All districts should be o	
3. Unassigned Census Blocks	Plan does not meet Criteria

4. Change Description

The proposed map is amending district lines for District 2, District 5, District 7, District 9, and District 14. The proposed map maintains communities who share similar interest such as Owenwood, Parkdale, Ash Creek Greenbelt, Claremont, Hillridge, Old Buckner Terrace and Lakeland Hills. The redesigned borders will allow for the continuation of collaboration between neighborhoods and community stakeholders for ongoing and future capital improvement projects, corridor studies, and future development of parks and recreation centers in the area. Collaboration and funding for capital improvement projects are in place for the Parkdale and Fergueson corridor study and Lawnview public improvements. The proposed map is designed to keep the neighborhood of Parkdale/Lawnview intact with Parkdale Lake and keep the community in District 7. Over the past few decades, the neighborhood has

been advocating and working hard to keep their community together. The map is also designed to keep Deep Ellum Bark Park, Harwood Park, and Lubben park together. Adjusting the lines, will prevent disruption of the progress being done and will maintain communities together. The changes in District 9 were adjusted to keep the Casa View neighborhood together.

5. Change Impact

	Current Population	Changed Population	Change
District 2	97,201	92,292	-4,909
District 5	88,769	87,764	-1,005
District 7	89,122	88,841	-281
District 9	92,241	96,998	4,757
District 14	93,973	95,411	1,438

VAP Change Analysis

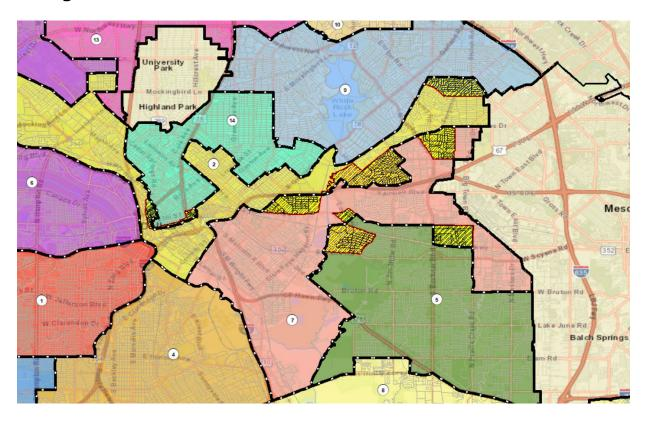
	Current Hisp%	Current NH-White%	Current NH-Black
District 2	40.30%	36.10%	14.60%
District 5	75.30%	7.20%	16.00%
District 7	42.70%	8.50%	45.50%
District 9	26.80%	53.80%	10.70%
District 14	13.80%	69.30%	7.30%

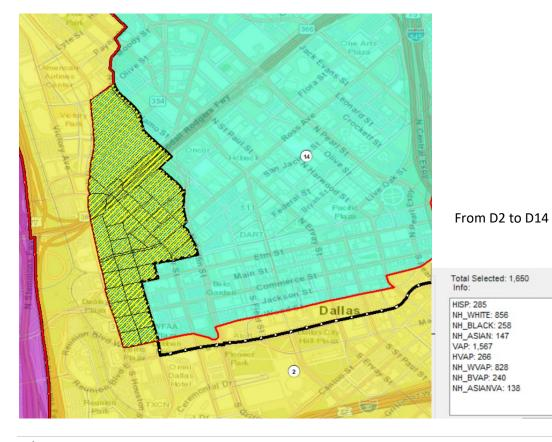
	Changed Hisp%	Changed NH-White%	Changed NH-Black
District 2	41.90%	34.30%	14.80%
District 5	75.00%	6.80%	16.60%
District 7	40.70%	10.90%	45.00%
District 9	28.70%	52.40%	10.50%
District 14	13.80%	69.00%	7.40%

Change Analysis

	Changed Hisp%	Changed NH-White%	Changed NH-Black
District 2	1.60%	-1.80%	0.20%
District 5	-0.30%	-0.40%	0.60%
District 7	-2.00%	2.40%	-0.50%
District 9	1.90%	-1.40%	-0.20%
District 14	0.00%	-0.30%	0.10%

Change Details



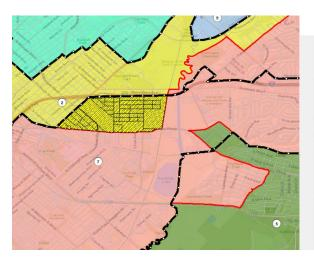




Total Selected: 212 Info:

HISP: 58 NH_WHITE: 95 NH_BLACK: 27 NH_ASIAN: 03 VAP: 167 HVAP: 41 NH_WVAP: 82 NH_BVAP: 18 NH_ASIANVA: 03

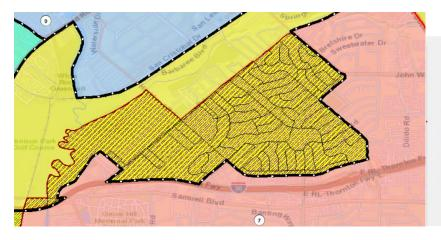
From D14 to D2



Total Selected: 3,036 Info:

HISP: 2,316 NH_WHITE: 103 NH_BLACK: 568 NH_ASIAN: 10 VAP: 2,291 HVAP: 1,693 NH_WVAP: 98 NH_BVAP: 465 NH_ASIANVA: 06

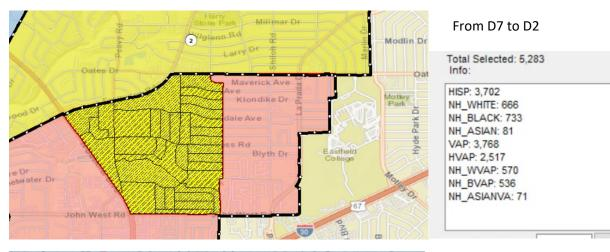
From D7 to D2



Total Selected: 7,033 Info:

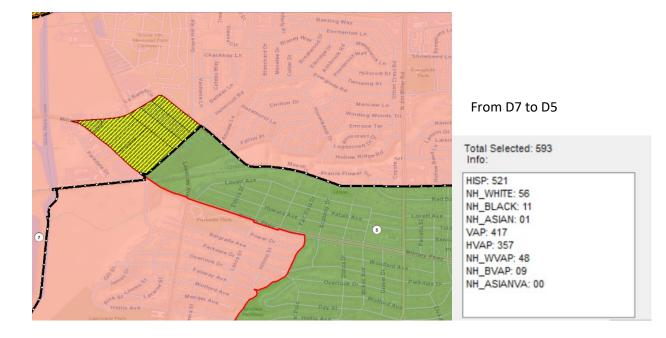
HISP: 3,222 NH_WHITE: 2,215 NH_BLACK: 1,291 NH_ASIAN: 80 VAP: 5,411 HVAP: 2,184 NH_WVAP: 1,962 NH_BVAP: 1,014 NH_ASIANVA: 76

From D2 to D7





From D2 to D9

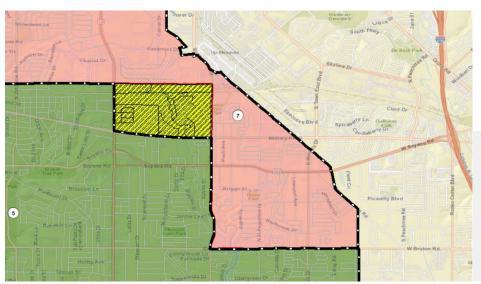




From D5 to D7

Total Selected: 2,814 Info:

HISP: 2,161 NH_WHITE: 410 NH_BLACK: 176 NH_ASIAN: 04 VAP: 2,056 HVAP: 1,495 NH_WVAP: 381 NH_BVAP: 141 NH_ASIANVA: 00



From D7 to D5

Total Selected: 1,172 Info:

HISP: 543 NH_WHITE: 36 NH_BLACK: 566 NH_ASIAN: 11 VAP: 752 HVAP: 350 NH_WVAP: 26 NH_BVAP: 355 NH_ASIANVA: 11

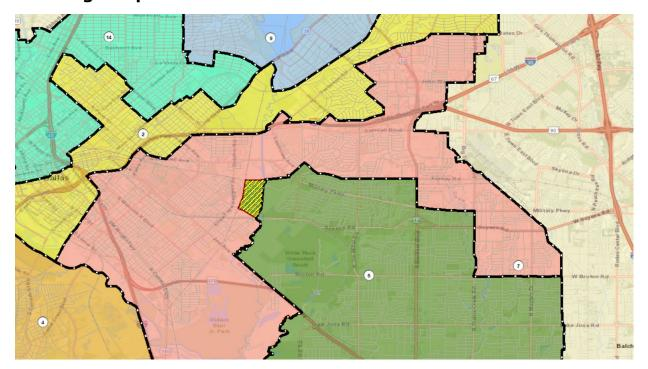


City of Dallas 2021-22 Redistricting

District 5 Map Modification -1 Analysis - (ID-132390)

Modification Summary – MOD ID: COD-CC-Dist5-Mod 1 (Submitter: CM Resendez)
Date Submitted: - 6-14-2022
Current Status : Requested modification to the Redistricting Plan as modified on 6-8-2022 by the City Council
REVIEW CRITERIA FOR PLAN ACCEPTANCE
1. Maximum Deviation Less than 10%: Population Difference between most populated and least populated district divided by ideal population is less than 10%
Plan meets Criteria Plan Max Deviation – 9.05%
2. Contiguity: All districts should be geographically contiguous.
$oxed{oxed}$ Plan meets Criteria $oxed{oxed}$ Plan does not meet Criteria
3. Unassigned Census Blocks $oxedsymbol{oxed}$ Plan meets Criteria $oxedsymbol{\Box}$ Plan does not meet Criteria
4. Change Description
Extend the northwestern boundary of District 5 to include Parkdale Lake.

5. Change Impact



No impact on population.



City of Dallas 2021-22 Redistricting

District 6 & 13 Map Modification -1 Analysis – (ID-132432)

Modification Summary - MOD ID: COD-CC-Dist6-13-Mod 1 (Submitter: CM Gay Willis (D13) & CM Omar Narvaez (D6))
Date Submitted: - 6-16-2022
Current Status : Requested modification to the Redistricting Plan as modified on 6-8-2022 by the City Council
REVIEW CRITERIA FOR PLAN ACCEPTANCE
1. Maximum Deviation Less than 10%: Population Difference between most populated and least populated district divided by ideal population is less than 10%
Plan meets Criteria Plan Max Deviation – 9.05%
2. Contiguity: All districts should be geographically contiguous. Plan meets Criteria Plan does not meet Criteria
3. Unassigned Census Blocks $oxedsymbol{oxtime}$ Plan does not meet Criteria

4. Change Description

This amendment respects the wishes of residents of D6 and D13 with minimal change to demographics based on the original map submitted.

This amendment:

- --uses Lenel Place as the border between D6 and D13 in Midway Hollow (south of Walnut Hill/ east of Marsh Lane/ north of NW HWY/west of Midway Road).
- --Moves into D 6 the neighborhood between Northaven Road and Royal Lane, west of Webb Chapel.
- --Keeps neighborhoods south of Forest Lane between Josey Lane and Webb Chapel (north of Royal) in D13.

5. Change Impact

Total Population Change Analysis

	Current Population	Changed Population	Change
District 6	89,772	89,247	-525
District 13	95,868	96,393	525

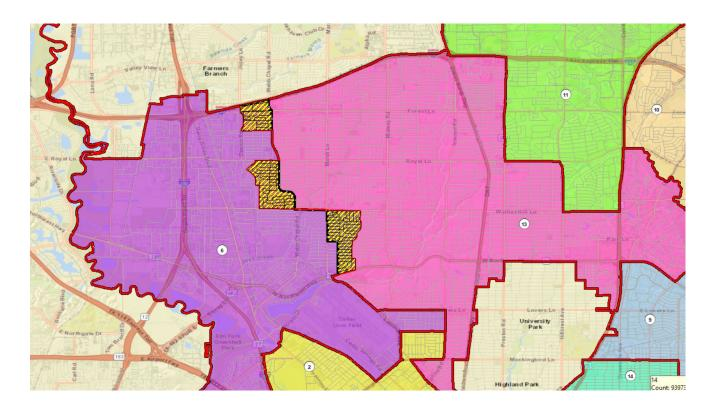
VAP Change Analysis

	Current Hisp%	Current NH-White%	Current NH-Black
District 6	65.80%	14.30%	15.60%
District 13	22.10%	59.20%	9.20%

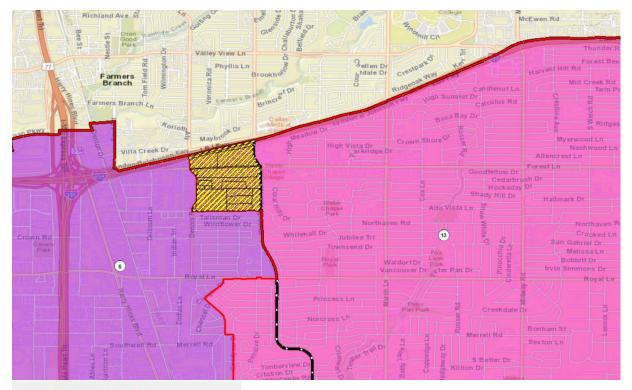
	Changed Hisp%	Changed NH-White%	Changed NH-Black
District 6	66.10%	14.20%	15.50%
District 13	22.10%	58.90%	9.30%

Change %

	Changed Hisp%	Changed NH-White%	Changed NH-Black
District 6	0.30%	-0.10%	-0.10%
District 13	0.00%	-0.30%	0.10%



Change Details

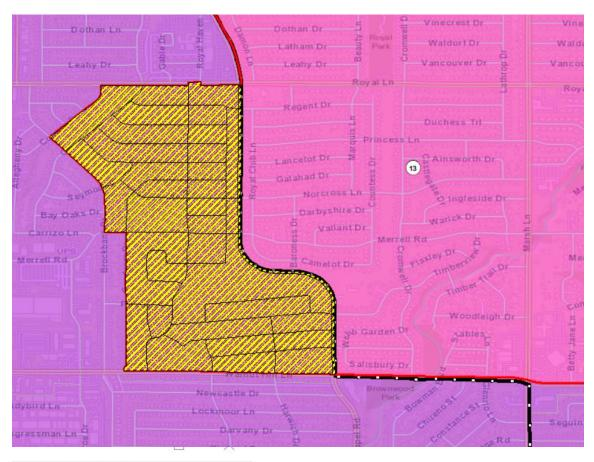


Total Selected: 1,015

Info:

HISP: 381 NH_WHITE: 351 NH_BLACK: 134 NH_ASIAN: 105 VAP: 904 HVAP: 297 NH_WVAP: 342 NH_BVAP: 131 NH_ASIANVA: 94

From D6 to D13



Total Selected: 2,297 Info:

HISP: 1,195
NH_WHITE: 890
NH_BLACK: 90
NH_ASIAN: 66
VAP: 1,788
HVAP: 847
NH_WVAP: 782
NH_BVAP: 73
NH_ASIANVA: 51

From D6 to D13



Total Selected: 2,758

Info:

HISP: 1,335

NH_WHITE: 1,205 NH_BLACK: 59 NH_ASIAN: 73 VAP: 2,203 HVAP: 993

NH_WVAP: 1,041 NH_BVAP: 51 NH_ASIANVA: 61 From D13 to D6